Environmental Information





Western States Water Council's Water Data Exchange (WaDE) Update

Sara Larsen, WSWC

2015 Exchange Network National Meeting

Supporting the Business of Environmental Protection

September 29–October 1, 2015 Sheraton Philadelphia Society Hill Hotel Philadelphia, Pennsylvania

http://www.exchangenetwork.net/en2015

ABSTRACT

The Western States Water Council (WSWC), in collaboration with the Department of Energy (DOE), Western Governors' Association (WGA), Western States Federal Agency Support Team (WestFAST), Texas Council of Environmental Quality (TCEQ) and the Exchange Network, have been developing a water data exchange project for sharing and publishing water availability, water use, and other water planning information created by its member states' water agencies. WSWC efforts include laying the foundation for the exchange by reviewing members' water data and IT capabilities, and developing a common vocabulary that could support much of the states' most commonly generated datasets. Member states are working hard to complete their WaDE deployments. Once existing state data are shared, the WSWC hopes to host a discussion on what workflow tasks/data elements could be included or modified by their members to arrive at a more comparable, regional picture of water data in the West.

Background: Data-sharing

Water Needs and Strategies for a Sustainable Future: Next Steps











Streamgages, Basin Budgets, Water Rights/Permits, Diversions and Consumptive Use, Regulatory Limits, Availability

Big Picture Goals

- To better enable the states to share data with each other, the public and federal agencies
- Encourage sharing of federal data using standardized schemas (formats) with the states, to assist with their planning efforts

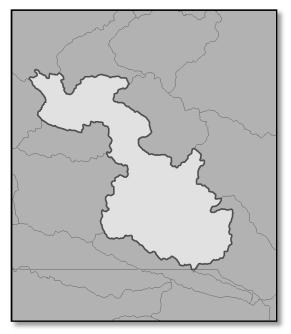
Groundwork

- Variability between the states and a common schema (format) for water planning data
- Develop prototypes for databases and web services
- Outreach and education
- Encourage use of standardized data schemas where appropriate (WaterML, GWML, etc.)

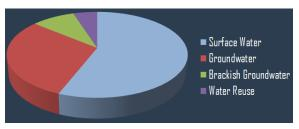


Types of Data Exchanged

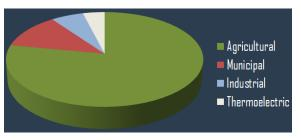
• Summary-level data



Availability Summary: 2,000 AFY



Water Use Summary: 1,500 AFY

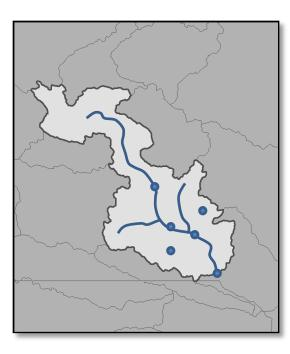


Water Supply and Regulatory Information

Types of Data Exchanged

• Detailed/site-specific

data



Water Rights/Permit Data

- Owner
- Beneficial Use
- Legal Status
- Priority Date

Diversions

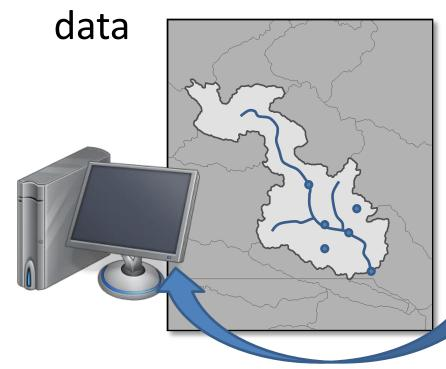
Locations, Amounts

Uses

- Locations, Amounts
- Return Flows
- Locations, Amounts

Types of Data Exchanged

Detailed/site-specific



<WC:WaDE xmlns:WC="http://www.exchangenetwork.net/schema/WaDE/0.2">

<WC:Organization>

<WC:OrganizationIdentifier>SAMPLEI</WC:OrganizationIdentifier> <WC:OrganizationName>Sample Water Agency I</WC:OrganizationName> <WC:PerviewDescription>Water Planning</WC:PerviewDescription> <WC:Contact>

<WC:FirstName>John</WC:FirstName> <WC:MiddleInitial>Q</WC:MiddleInitial> <WC:LastName>Public</WC:LastName> <WC·IndividualTitleText>Planner</WC·IndividualTitleText> <WC:EmailAddressText>john.q.public@sample.org</WC:EmailAddressText> <WC:TelephoneNumberText>8011234567</WC:TelephoneNumberText> <WC PhoneExtensionText>123</WC PhoneExtensionText> <WC:FaxNumberText>8011234567</WC:FaxNumberText> <WC:MailingAddress> <WC:MailingAddressText>100 Some Street</WC:MailingAddressText> <WC:SupplementalAddressText>Suite 100</WC:SupplementalAddressText> <WC:MailingAddressCityName>Murray</WC:MailingAddressCityName> <WC:MailingAddressStateUSPSCode>UT</WC:MailingAddressStateUSPSCode> <WC:MailingAddressCountryCode>US</WC:MailingAddressCountryCode> <WC:MailingAddressZIPCode>84107</WC:MailingAddressZIPCode> </WC:MailingAddress> </WC:Contact>

<WC:Report>

<WC:ReportIdentifier>2012ALL</WC:ReportIdentifier>

Funding Status - 2015

- States had limited funding for WaDE so WSWC staff have worked to find additional resources (WA, OR, ID, OK, TX, CA, SD, and NV).
- Some states are deploying with minimal or no assistance (WY, UT, CO, NE, KS).

Technology Update for 2015

- WaDE Databases and web services are finalized for Version 0.2
- Cloud deployment option
- Online documentation for guiding partners on data-mapping, set up, etc.

Western States Water Council

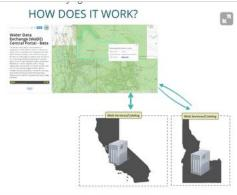
Water Data Exchange (WaDE) Central Portal -Beta

13

10

🗢 Edit

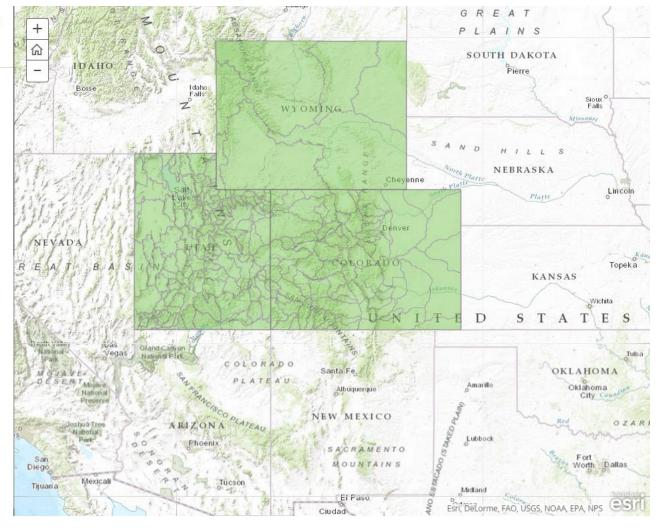
(uni)



Conceptual diagram of WaDE distributed framework

If this is your first visit to WaDE, please step through the short tutorial below for an overview of what type of data are accessible within the WaDE portal, how to access them, and what their limitations may be. Enjoy!







Western States Water Council - Water Data Exchange (WaDE) Catalog

Data shared within WaDE are organized by "reports," which are yearly encapsulations of the data, either a water year (Oct. 1st - Sep. 30th), an irrigation year (Nov. 1st - Oct. 31st), or a calendar year. There may be multiple reports for any given year based on the methods used to generate that report.

NOTICE For all data provided, please review the associated methodology information thoroughly to discover data provenance and quality before using, especially when comparing data between states or organizations.

Organization: Utah Division of Water Resources

Geospatial Reporting Unit: REPORTUNIT - 00-01-02

For a listing of methods used by Utah Division of Water Resources and shared within WaDE, click here.

To retrieve ALL of Utah Division of Water Resources's SUMMARY datasets OR ALL of its DETAILED (site-specific) datasets by report:

Report	Data Category	View Entire Report
2005	SUMMARY	<u>All Summary Data</u>
2006	SUMMARY	<u>All Summary Data</u>
2007	SUMMARY	<u>All Summary Data</u>
2008	SUMMARY	<u>All Summary Data</u>
2009	SUMMARY	<u>All Summary Data</u>
2010	SUMMARY	<u>All Summary Data</u>
2011	SUMMARY	<u>All Summary Data</u>
2012	SUMMARY	<u>All Summary Data</u>
2013	SUMMARY	All Summary Data

*Note: Requests for ALL DETAILED DATA may have more extensive data-retrieval times. Use the table below to access detailed datasets by data category and type.

To retrieve summaries or detailed datasets by report and by data category and type:



Western States Water Council - Water Data Exchange (WaDE) Summary Data

Back to Map About

NOTICE For all data provided, please review the associated methodology information thoroughly to discover data provenance and quality before using, especially when comparing data between states, organizations or applications.

Organization: Utah Division of Water Resources

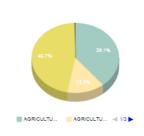
Geospatial Reporting Unit: UT - CUSTOM - 00-01-02 - Park Valley Related Web Feature Service(s) (WFS):

WFS Type WFS Link Unique ID Field

This summary is relevant for the reporting year: 2012

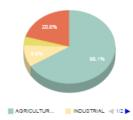
These data were reported on: 2015-03-22

<u>Water Use</u>




Beneficial Use	Consumptive Use?	Fresh/Saline	Source Type	Irrigation Type	Acres Irrigated	Population Served	Power Generated (MWH)	Amount	Units		End Date	Water Use Methodology
AGRICULTURE	N	FRESH	SURFACE					26204.634	acre feet/year	10/01	09/30	CONSUMPTIVE USE
AGRICULTURE	N	FRESH	GROUND					9293.639	acre feet/year	10/01	09/30	CONSUMPTIVE USE
AGRICULTURE	Y	FRESH	SW/GW					31303.630	acre feet/year	10/01	09/30	CONSUMPTIVE USE
MUNICIPAL/INDUSTRIAL	Ν	FRESH	SURFACE					12.900	acre feet/year	10/01	09/30	CONSUMPTIVE USE
MUNICIPAL/INDUSTRIAL	N	FRESH	GROUND					176.450	acre feet/year	10/01	09/30	CONSUMPTIVE USE
MUNICIPAL/INDUSTRIAL	N	FRESH	SW/GW					71.061	acre feet/year	10/01	09/30	CONSUMPTIVE USE

þ.



Beneficial Use	Consumptive Use?	Fresh/Saline	Source Type	Irrigation Type	Acres Irrigated	Population Served	Power Generated (MWH)	Amount	Units	Start Date	End Date		Water Use Methodology
AGRICULTURAL IRRIGATION	Y	FRESH	SURFACE					389324.000	acre feet/year	10/01	9/30	2	Green River Basin Report Consumptive Use Estimation
INDUSTRIAL	Y	FRESH	SURFACE					56833.000	acre feet/year	10/01	9/30	2	Green River Basin Report Consumptive Use Estimation
MUNICIPAL/DOMESTIC/STOCK	Y	FRESH	SURFACE			60284.000		21859.000	acre feet/year	10/01	9/30	2	Green River Basin Report Consumptive Use Estimation
RESERVOIR EVAPORATION	Y	FRESH	SURFACE					121300.000	acre feet/year	10/01	9/30	2	Green River Basin Report Consumptive Use Estimation

Derived Water Supply



Supply Type	Amount Units		Unique ID	Water Supply Methodology			
TOTAL ANNUAL FLOW ESTIMATE - DRY	1452316.000	acre feet/year	2	<u>Green River Basin Annual</u> <u>Streamflow</u>			
TOTAL ANNUAL FLOW ESTIMATE - NORMAL	2381316.000	acre feet/year	2	<u>Green River Basin Annual</u> <u>Streamflow</u>			
TOTAL ANNUAL FLOW ESTIMATE - WET	3553316.000	acre feet/year	2	<u>Green River Basin Annual</u> <u>Streamflow</u>			

💼 🕙 file:///C:/Users/slarsen/Desktop/DEPLOYMENT/FunctionUpdate/TESTING/POSTGRES DETAIL/WADE_R.XML_DIVERSION_DETAIL.xml

م

<WC:WaDE>

- <WC:ReportDetails>
- -<WC:WaterAllocation>
 - <WC:AllocationIdentifier>1002</WC:AllocationIdentifier>
 - <WC:AllocationOwnerName>JORDAN VALLEY WATER CONSERVANCY</WC:AllocationOwnerName>
 - <WC:ApplicationDate>2012-01-01</WC:ApplicationDate>
 - <WC:PriorityDate>2012-01-01</WC:PriorityDate>
 - <WC:EndDate>2013-01-01</WC:EndDate>
 - <WC:LegalStatusCode>APPROVED</WC:LegalStatusCode>
 - -<WC:DetailLocation>
 - <WC:StateCode>UT</WC:StateCode>
 - <WC:ReportingUnitIdentifier>16020204</WC:ReportingUnitIdentifier>
 - <WC:HydrologicUnitCode>16020204</WC:HydrologicUnitCode>
 - </WC:DetailLocation>
 - -<WC:ConsumptiveUse>
 - <WC:WaterUserIdentifier>1</WC:WaterUserIdentifier>
 - <WC:WaterUserName>JORDAN VALLEY WATER CONSERVANCY</WC:WaterUserName>
 - -<WC:DetailLocation>
 - <WC:StateCode>UT</WC:StateCode>
 - <WC:ReportingUnitIdentifier>16020204</WC:ReportingUnitIdentifier>
 - <WC:HydrologicUnitCode>16020204</WC:HydrologicUnitCode>
 - </WC:DetailLocation>
 - -<WC:WaterUseEstimate>
 - <WC:WaterUseContext>SAMPLE1</WC:WaterUseContext>
 - <WC:WaterUseTypeName>MUNICIPAL/INDUSTRIAL</WC:WaterUseTypeName>
 - -<WC:UseAmount>
 - <WC:SourceTypeName>STREAM</WC:SourceTypeName>
 - <WC:FreshSalineIndicator>FRESH</WC:FreshSalineIndicator>
 - <WC:SourceName>SURFACE</WC:SourceName>
 - <WC:ThermoElectricWaterSupply>
 - <WC:GeneratorTypeName>SOLAR</WC:GeneratorTypeName>
 - <WC:PowerCapacityNumber>10.000</WC:PowerCapacityNumber>
 - </WC:ThermoElectricWaterSupply>
 - -<WC:UseVolume>
 - <WC:AmountNumber>1000.000</WC:AmountNumber>
 - <WC:AmountUnitsCode>AC-FT</WC:AmountUnitsCode>
 - <WC:ValueTypeCode>R</WC:ValueTypeCode>
 - -<WC:Method>
 - <WC:MethodContext>SAMPLE1</WC:MethodContext>
 - <WC:MethodName>CONSUMPTIVE USE</WC:MethodName>
 - </WC:Method>
 - -<WC:TimeFrame>
 - <WC:TimeFrameStartName>01/01</WC:TimeFrameStartName> <WC:TimeFrameEndName>12/31</WC:TimeFrameEndName>

WGA, etc.

 Models, maps, planning, coordination, cooperation, visualization.....

Sandia & Other Map Applications

 WaDE assembles estimates from state agencies using common data schema

WaDE: Data Aggregation

 State agency ingests NGWMN data into groundwater models to estimate current aquifer status or water availability - publishes estimate to WaDE

Data Review & Interpretation

 Example: Groundwater elevations or streamflow reported using WATERML, GWML, or other...

Sensor/Measurement Data




POLICY



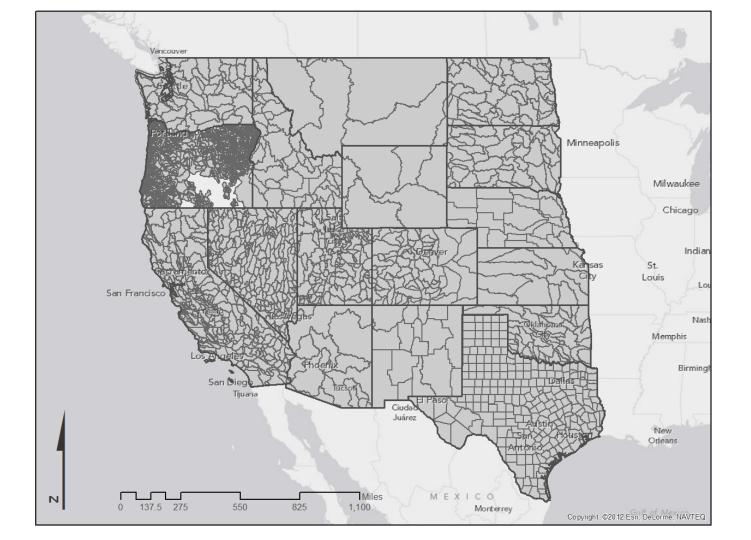


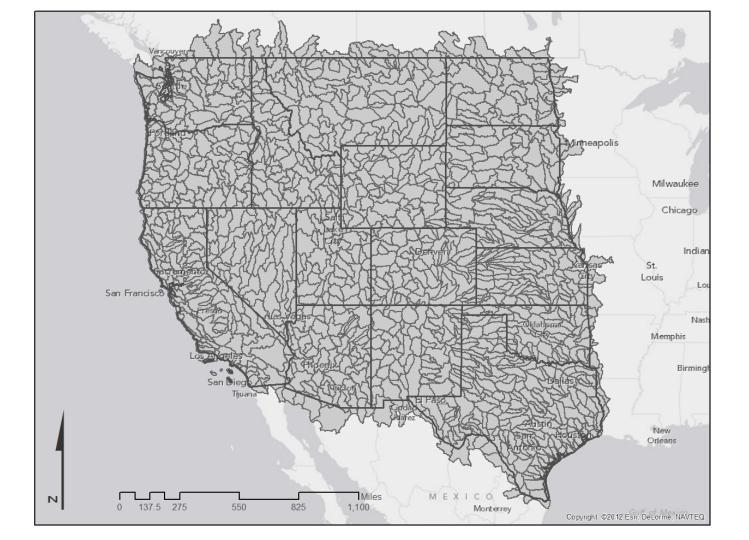












Questions?



To learn more or to participate in workgroups, etc., please see:

www.westernstateswater.org

and click on the "WADE" tab

WESTERN STATES WATER COUNCIL

OR

email Sara Larsen: saralarsen (at) wswc.utah.gov